

i-Tree Open Academy Summer 2023

Session 3: The view from the top

Measuring your tree canopy with i-Tree Canopy and OurTrees

August 16, 2023 1:00pm Eastern Time Davey Institute/USDA Forest Service

















Accessing the Science of Tree Benefits



- www.itreetools.org
- Sessions 1 & 2 now online!
- No Session Next Week!
- Office hours (8/25 and 9/7 @ 1:00)
- Use Chat for questions
- Certificates of completion available after Academy close



i-Tree Open Academy -Summer 2023

What:

Join us for the second round of our newest learning series! The i-Tree Open Academy will provide a broad introduction to the i-Tree suite of tools. This is a virtual opportunity for anyone interested in better understanding the benefits of trees and exploring the latest i-Tree has to offer. The Summer 2023 i-Tree Open Academy will cover the same material as in our Spring 2023 Open Academy with a few minor updates based on attendee feedback. There is no fee for the Academy, and we can accept the first 250 participants to each live session. Register by filling out the participant form.

This is our second attempt at an open format academy. Our intent is to help as many folks as possible get started working with i-Tree. Feel free to attend only the sessions you are interested in or view the recordings if you can't make the live session. We look forward to your engagement and feedback as we try to find new ways to connect with new audiences around the benefits of trees.

Who:

The intended audience is new i-Tree users or folks who haven't checked-in for a few years. The Academy will serve as a refresher and an introduction to the newest tools and features.

We will be offering continuing education credits (CEUs) for both the International Society of Arboriculture (ISA) and the New Jersey state Urban and Community Forestry program. One CEU is available for each of the live sessions attended.

How:

All sessions will be streamed live via this Microsoft Teams link. All sessions will be recorded and posted below as well as on the i-Tree YouTube channel, so that you can catch up on anything you missed. There are no requirements for this course, and there will be self-directed exercises that you can use to gain experience using the tools. You are encouraged to submit any questions related to the course via info@itreetools.org, and there will be opportunities to ask questions during certain live sessions and office hours.

When:

Each dession is one hour long an doffered Wednesdays at 1:00 pm (Eastern US time). Note: Office hours days and times may vary.

- August 2nd Introduction to i Nee. Understand the basic science of i-Tree and the USFS research behind it. Explore the relationships between the i-Tree tools and the data they provide. Start to consider which i-Tree tools will be best for the application you have in mind.
 - Video recording
 - Presenter slides
 - Self-directed exercise Segmon

■ O&tA

August 9th – Online with MyTree, i-Tree Design, and i-Tree Planting. Explore the easiest to use online i-Tree tools for individual trees. Get a
better sense of their advantages and most common uses.

Plan for today

- 1. Introduce the online canopy tools
- 2. i-Tree Canopy Demo
- 3. i-Tree Canopy for change analysis
- 4. OurTrees Demo

i-Tree Team

Jason Henning
Eric Greenfield
Krista Heinlen
Dave Bloniarz
Jay Heppler
Scott Maco
Ana Castillo









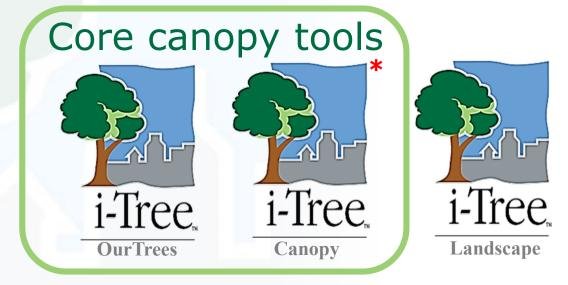
The 2023 i-Tree Suite of Tools



Core individual tree tools







*i-Tree Tools that can be used internationally















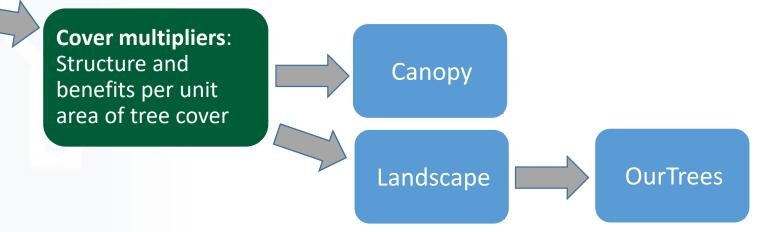




i-Tree Tool Relationships



Eco: Tree/Population Ecosystem Services Calculator

















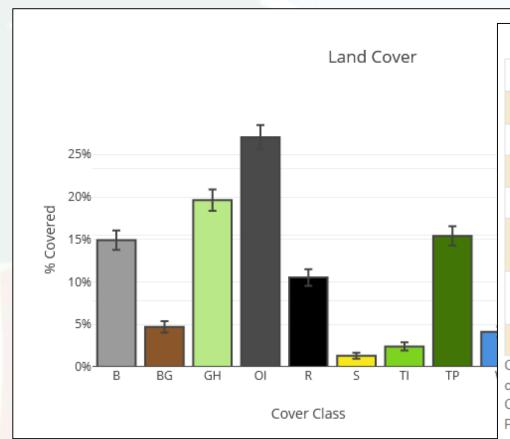


What does i-Tree Canopy give you?



Structure: Estimate of canopy and other landcover with standard error

Function and value: Ecosystem service estimates for carbon, hydrology, and air pollution



Tree Benefit Estimates: Air Pollution (English units)							
Abbr.	Description	Amount (T)	±SE	Value (USD)	±SE		
СО	Carbon Monoxide removed annually	3.28	±0.25	\$2,042	±153		
NO2	Nitrogen Dioxide removed annually	8.12	±0.61	\$1,956	±147		
О3	Ozone removed annually	57.37	±4.31	\$77,040	±5,782		
SO2	Sulfur Dioxide removed annually	1.54	±0.12	\$120	±9		
PM2.5	Particulate Matter less than 2.5 microns removed annually	2.85	±0.21	\$156,116	±11,718		
PM10*	Particulate Matter greater than 2.5 microns and less than 10 microns removed annually	7.97	±0.60	\$26,901	±2,019		
Total		81.12	±6.09	\$264,175	±19,828		

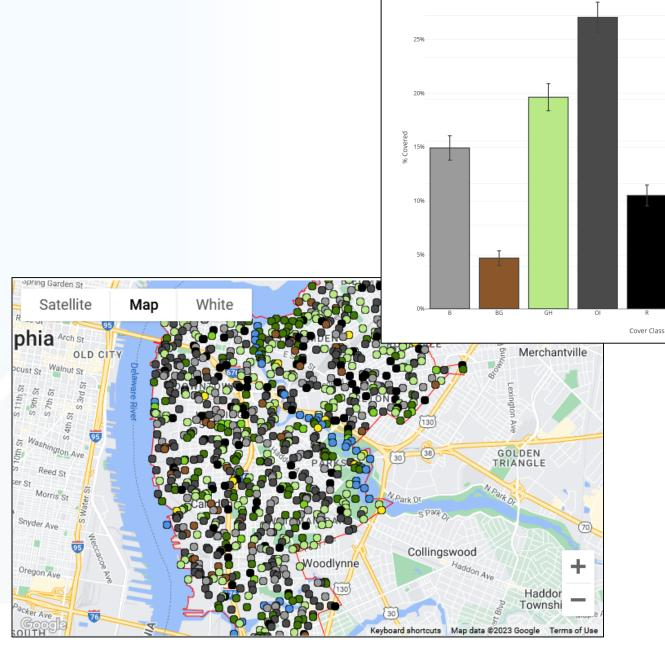
Currency is in USD and rounded. Standard errors of removal and benefit amounts are based on standard errors of sampled and classified points. Air Pollution Estimates are based on these values in T/mi²/yr @ \$/T/yr and rounded:

CO 0.697 @ \$622.27 | NO2 1.724 @ \$240.80 | O3 12.179 @ \$1,342.88 | SO2 0.326 @ \$78.22 | PM2.5 0.604 @ \$54,870.15 |

PM10* 1.691 @ \$3,377.18 (English units: T = tons (2,000 pounds), mi² = square miles)

Why measure tree canopy?


- The first step in managing your community's trees
- Establish a baseline
- Set goals
- Quickly estimate ecosystem services at scale
- Where is your community headed?



Cover Chart

The science of i-Tree Canopy

Statistics





Benefits multipliers

Environmental Pollution 178 (2013) 229-236



Contents lists available at SciVerse ScienceDirect

Environmental Pollution

journal homepage: www.elsevier.com/locate/envpol



Carbon storage and sequestration by trees in urban and community areas of the United States



David J. Nowak a,*, Eric J. Greenfield A, Robert E. Hoehn B, Elizabeth Lapoint B

^a USDA Forest Service, Northern Research Station, Syracuse, NY 13210, USA
^b USDA Forest Service, Northern Research Station, Durham, NH 03824, USA

ARTICLE INFO

Article history: Received 17 December 2012 Received in revised form 10 March 2013 Accepted 12 March 2013

Keywords: Ecosystem services Global climate change Urban forestry Tree cover Forest inventory

ABSTRACT

Carbon storage and sequestration by urban trees in the United States was quantified to assess the magnitude and role of urban forests in relation to climate change. Urban tree field data from 28 cities and 6 states were used to determine the average carbon density per unit of tree cover. These data were applied to statewide urban tree cover measurements to determine total urban forest carbon storage and annual sequestration by state and nationally. Urban whole tree carbon storage densities average 7.69 kg C m $^{-2}$ of tree cover and sequestration densities average 0.28 kg C m $^{-2}$ of tree cover per year. Total tree carbon storage in U.S. urban areas (c. 2005) is estimated at 643 million tonnes (\$50.5 billion value; 95% CI = 597 million and 690 million tonnes) and annual sequestration is estimated at 25.6 million tonnes (\$2.0 billion value; 95% CI = 23.7 million to 27.4 million tonnes).

Published by Elsevier Ltd.

Carbon methods
Hydrology and air pollution methods
Statistics calculations

Example: Ward level canopy assessments in the UK



Research

UK Urban Canopy Cover

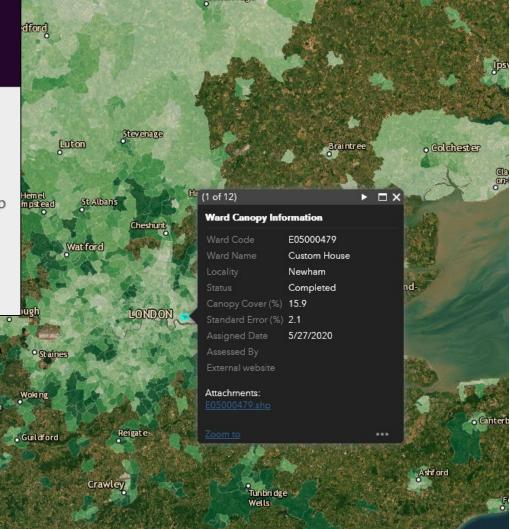
HOME > RESEARCH > I-TREE ECO > UK URBAN CANOPY COVER

Can you help us build an urban canopy cover map for the UK?

Trees for Cities, Brillianto, Woodland Trust and Forest Research are hosting a citizen science project to map the canopy cover of towns and cities across the England, Scotland, Wales and Northern Ireland.

You can help us to build this **canopy cover map for the UK** by measuring the canopy cover in your local area.

Basingstoke

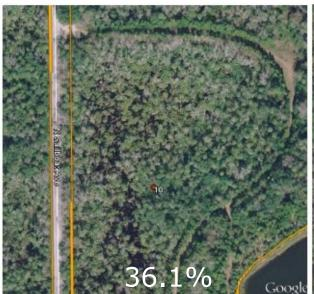


Example:

Canopy Change in Crystal River, FL

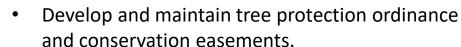








Protect & Maintain Existing Trees





Ensure proper pruning in utility corridors.

Minimize & Restore Urban Tree Canopy Lost to Age, Mortality & Land Conversion

- Specify strategies within a Comprehensive Land Use Plan
- Adopt subdivision, zoning, and landscape ordinances.

Promote Public Education & Awareness

- Promote tree benefits (e.g., community website, newsletter, water bill insert)
- Promote proper tree planting
- Develop or participate in tree planting campaigns

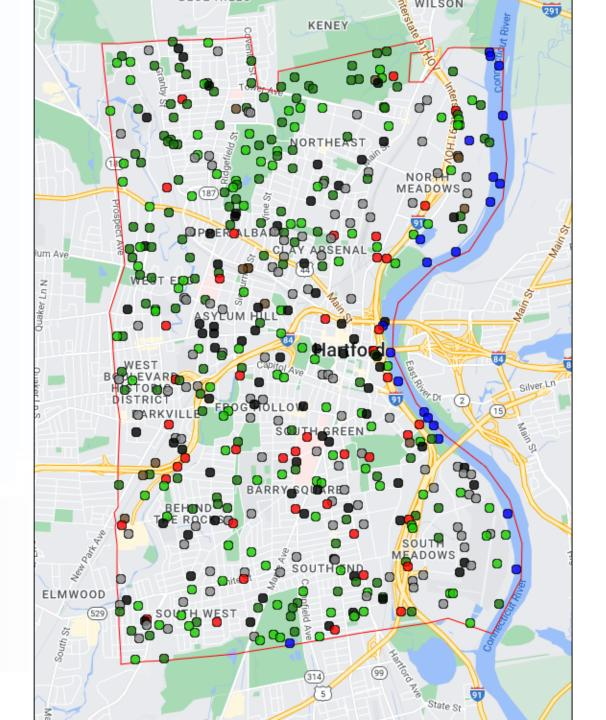
Plant New Trees

- Identify and prioritize planting sites communitywide
- Assess species diversity needs.
- Identify how trees will be maintained



Key features of i-Tree Canopy

- Flexible
- Precise results
- Quick turnaround
- Recent imagery
- Establish a baseline and set goals
- Change analysis





OurTrees

We've already done the hard work for selected geographies in the US.

OurTrees Benefits



Trees in Chester, PA

Serving Size:

9.59% tree canopy on 297 acres 54.33% impervious surfaces over 1,683 acres

Total benefits for this year: \$227,664

	Annual values:
Carbon Dioxide Uptake	\$54,659
Carbon Sequestered	320 <u>tn</u>
CO ₂ Equivalent ¹	1,175 <u>tn</u>
Storm Water Mitigation	\$35,630
Runoff Avoided	4 <u>MG/y</u> r
Rainfall Intercepted	22 MG/yı
Air Pollution Removal	\$137,376
Carbon Monoxide	254 <u>lb/y</u> ı
Ozone	13,088 <u>lb/y</u> ı
Nitrogen Dioxide	2,411 <u>lb/y</u> ı
Sulfur Dioxide	1,761 <u>lb/y</u> ı
PM _{2.5}	1,046 <u>lb/y</u> ı

	Values are totals to date:		
Carbon Dioxide Uptake	\$1,541,288		
Carbon Storage	9,037 <u>tn</u>		
CO ₂ Equivalent ¹	33,136 tn		

OurTrees Story



The impacts of tree benefits can be hard to grasp.

Below are some real-world examples of how trees work hard for our community.

Trees in Chester, PA

Trees lower air temperature and absorb water, while impervious areas do the opposite.

Trees shade an area equivalent to 225 professional football fields!





The land area covered by impervious surfaces – typically buildings and pavement – is like a 2.6

square mile parking lot.

Annual Tree Benefits for Chester, PA

Sequestering carbon as wood in trees counteracts the CO₂ emissions of 230 gasoline powered passenger



The filtration and removal of air pollution by the leaves of trees is estimated to reduce acute respiratory symptoms and

exacerbated asthma by 30 incidents. This also prevents the loss of 0 school day(s) and 1 work

